



## **THALHIMER**

143± acres

On Southern Branch, Elizabeth River

Up to 71 acres of stable, working yard area with up to 27,000± of support and office improvements in five buildings











## WATER DEPTH

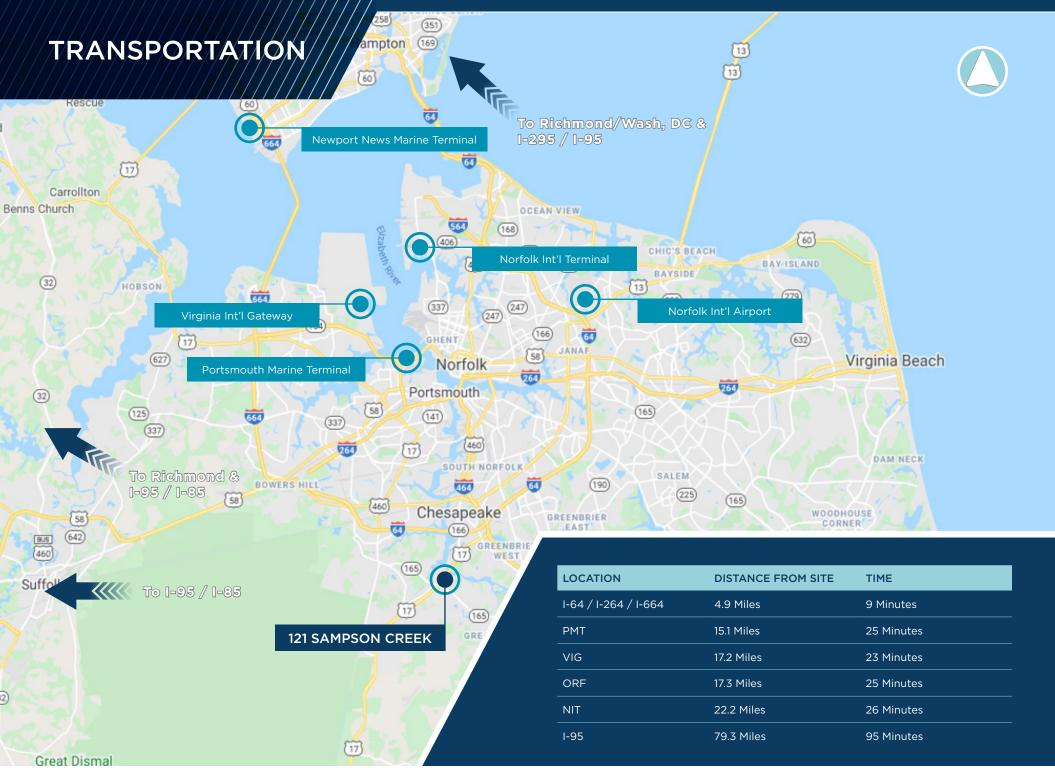
FROM 9'-9.5' MLW WITH ADJACENT ICW CHANNEL AT 12'-16' MLW; VESSEL/BARGE BASINS @ 6'-8'













Electric:	Dominion Virginia Power; 800A,480V, 3 Phase	
Gas:	Virginia Natural Gas; 2" LP	
Water:	16" main on SampsonCreek Rd. Site served by 2" line	
Sewer:	Septic; Hampton Roads Sanitation District 30-inch force main is on SampsonCreekRoad	
Telecommunications Provider:	Verizon; Cox	
Environmental:	2020 Phase I ESA	
Zoning:	M-3, Waterfront Industrial	

**Bulkhead:** 

1,000 'constructed 2012; 9' - 9.5 'MLW

draft; 6' avg in staging basins




## **BUILDING & STRUCTURES**

<b>3,600 SF</b> OFFICE	6,800 SF MECHANICS BUILDING	<b>1,250 SF</b> SHOP
<b>1,500 SF</b> OFFICE	2,500 SF STORAGE	<b>13,000 SF</b> TCC FABSHOP



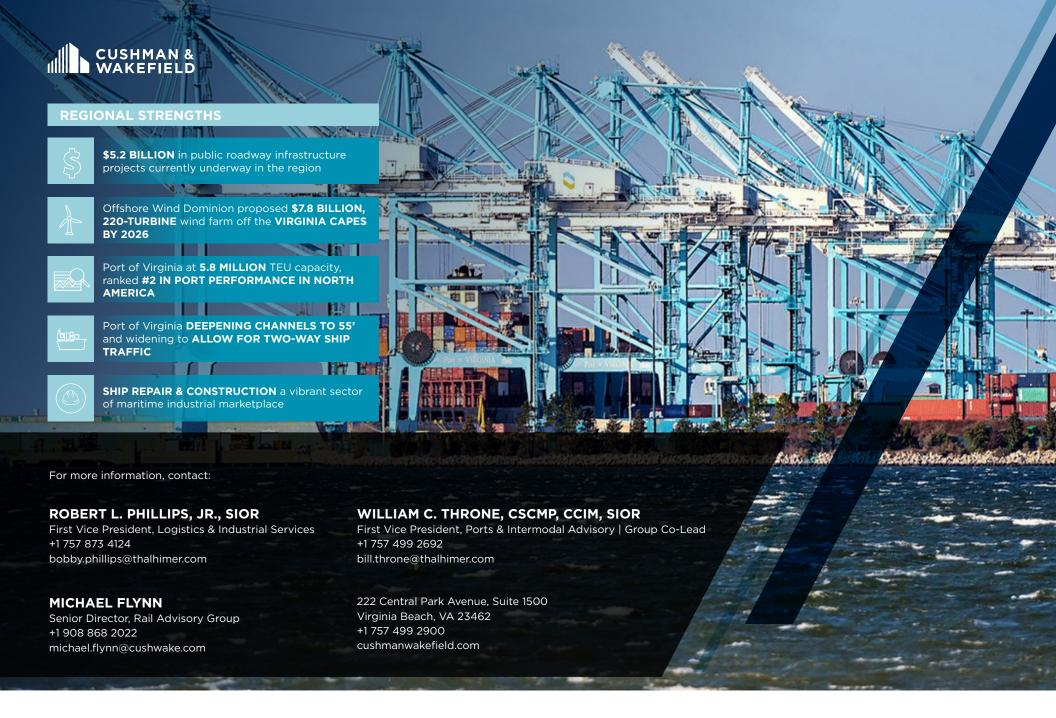












©2024 Cushman & Wakefield. All rights reserved. The information contained in this communication is strictly confidential. This information has been obtained from sources believed to be reliable but has not been verified. NO WARRANTY OR REPRESENTATION, EXPRESS OR IMPLIED, IS MADE AS TO THE CONDITION OF THE PROPERTY (OR PROPERTIES) REFERENCED HEREIN OR AS TO THE ACCURACY OR COMPLETENESS OF THE INFORMATION CONTAINED HEREIN, AND SAME IS SUBMITTED SUBJECT TO ERRORS, OMISSIONS, CHANGE OF PRICE, RENTAL OR OTHER CONDITIONS, WITHDRAWAL WITHOUT NOTICE, AND TO ANY SPECIAL LISTING CONDITIONS IMPOSED BY THE PROPERTY OWNER(S). ANY PROJECTIONS, OPINIONS OR ESTIMATES ARE SUBJECT TO UNCERTAINTY AND DO NOT SIGNIFY CURRENT OR FUTURE PROPERTY PERFORMANCE.